

FINAL

Northern Cities Management Area Technical Group

Northern Cities Management Area 2020 Annual Monitoring Report

Prepared for

City of Arroyo Grande • City of Grover Beach • Oceano Community Services District • City of Pismo Beach

April 9, 2021

2020 Hydrograph Excerpts Section 3

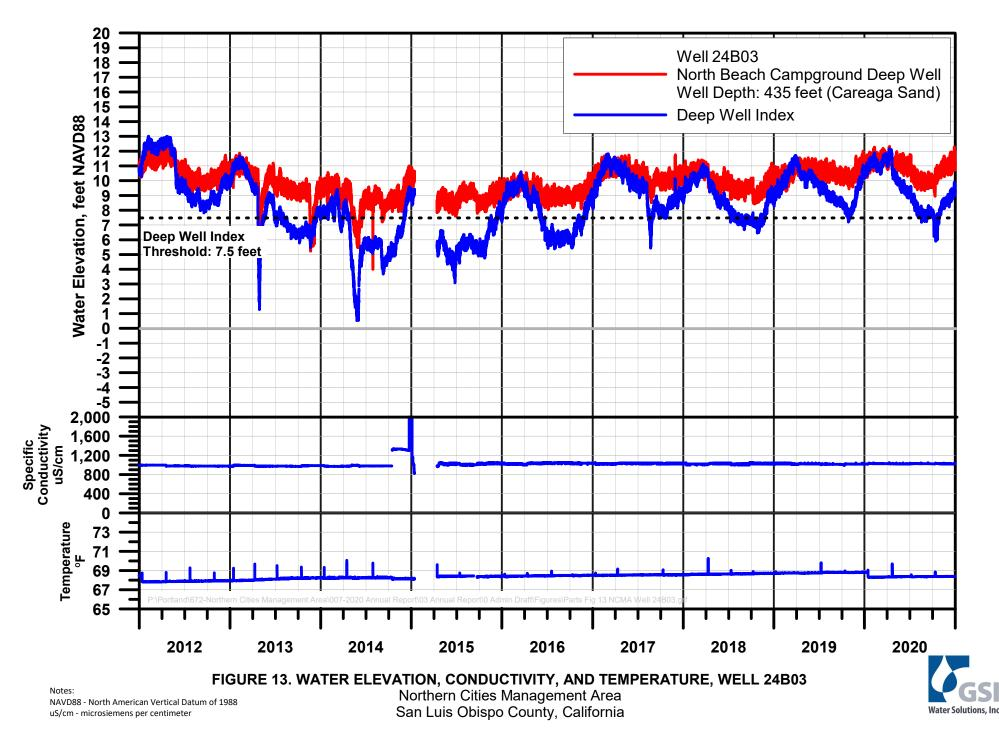
Prepared by: GSI Water Solutions, Inc.

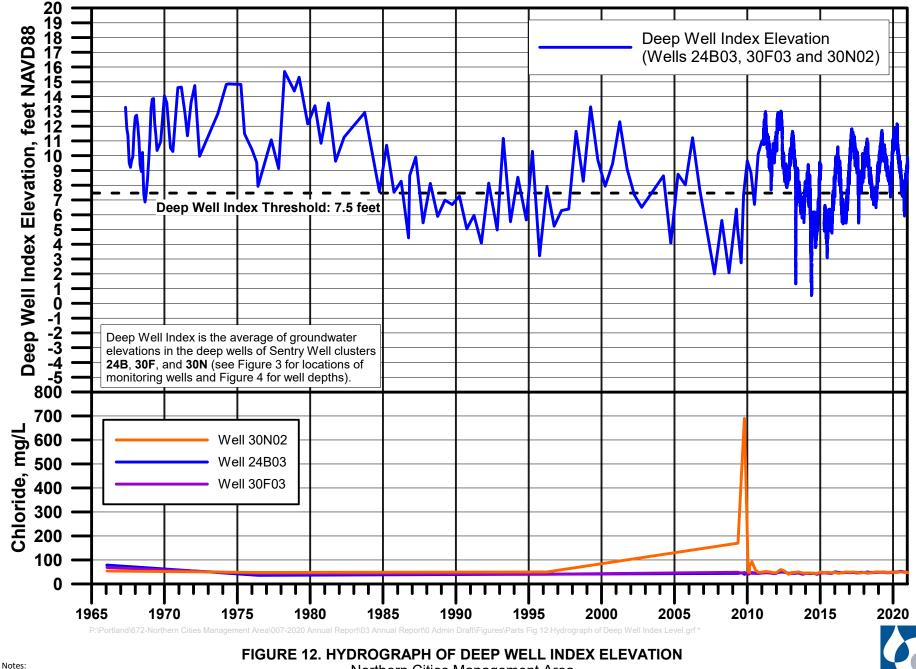
5855 Capistrano Avenue, Suite C, Atascadero, CA 93422

Table of Contents

<u>Hydrographs</u>

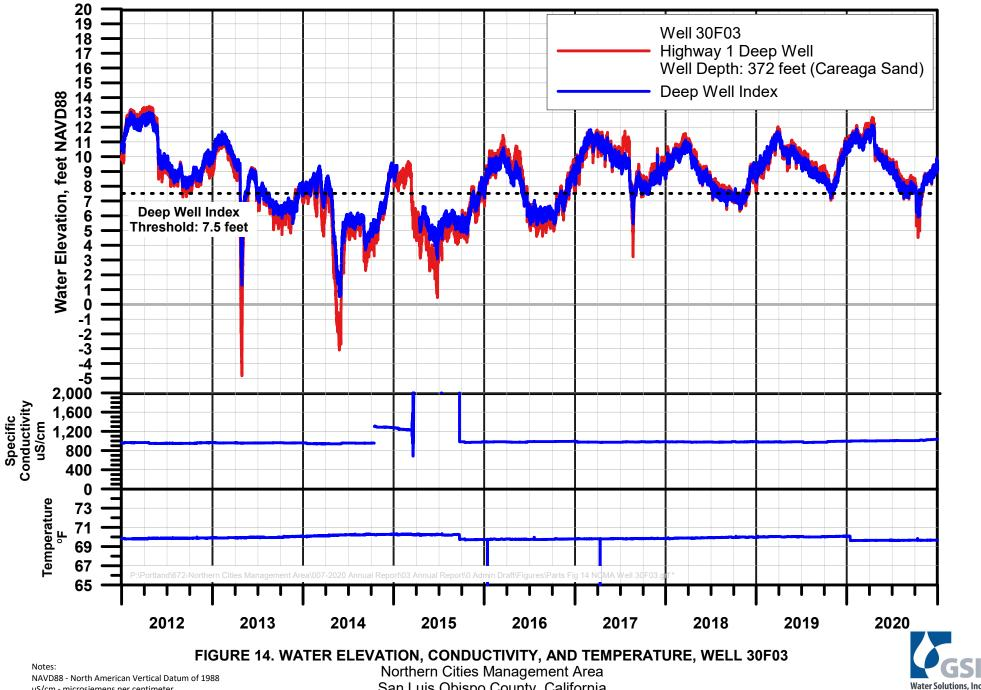
- 24B03 Hydrograph
- 24B03, 30F03, 30N02 Deep Well Index Hydrograph
- 30F03 Hydrograph
- 30N02 Hydrograph
- 32C03 Hydrograph
- 32D03, 32D11, 28K02, 30K03, 33K03 Hydrographs
- 36L01 Hydrograph
- 36L02 Hydrograph
- Sentry Well Hydrographs





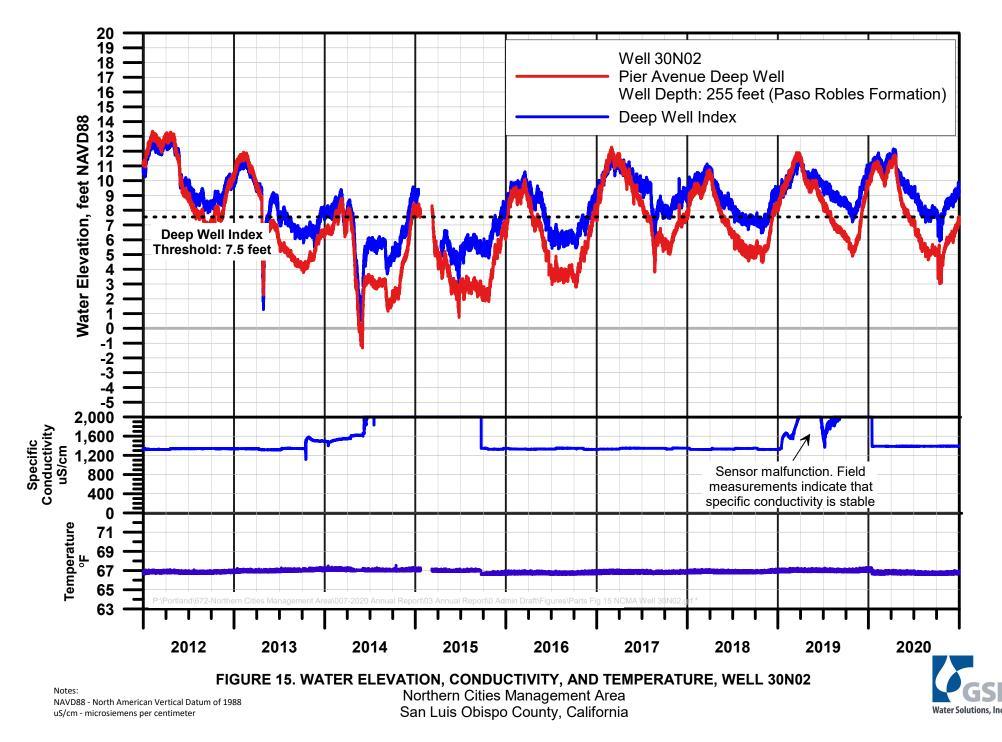
Notes: NAVD88 - North American Vertical Datum of 1988 mg/L - milligrams per liter Northern Cities Management Area San Luis Obispo County, California

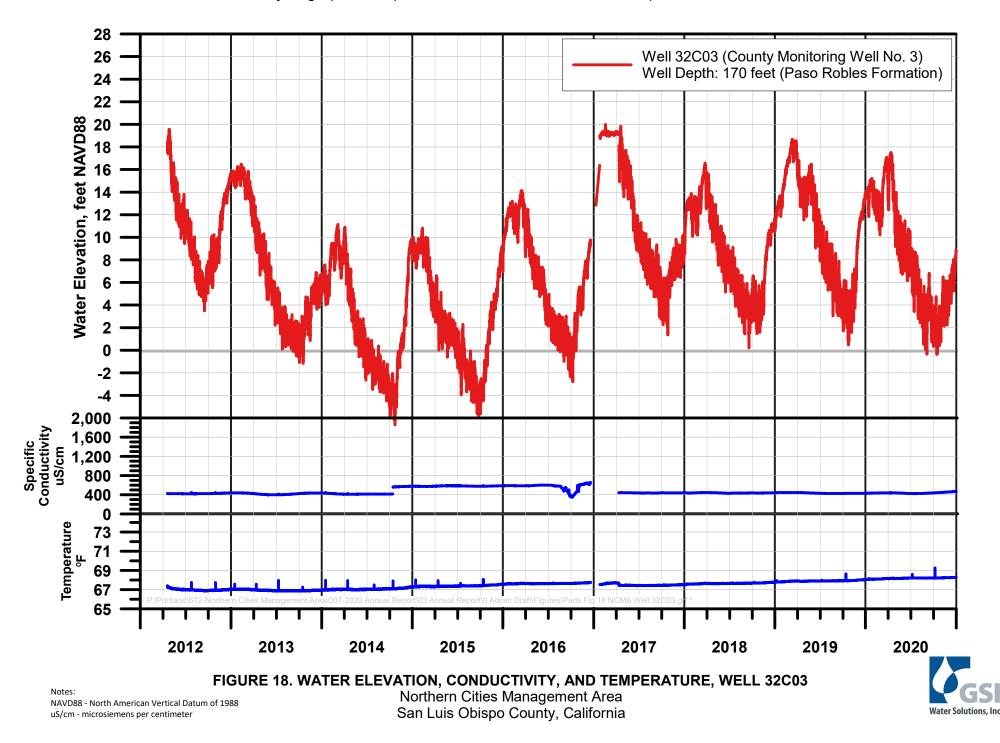
Water Solutions, Inc

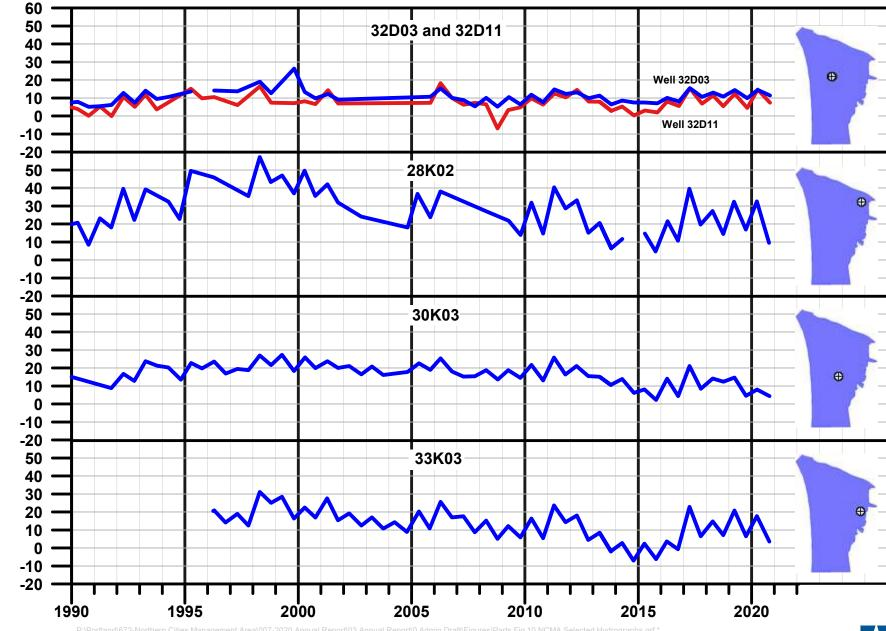


uS/cm - microsiemens per centimeter

San Luis Obispo County, California







Notes: NAVD88 - North American Vertical Datum of 1988

Water Elevation, feet NAVD88

FIGURE 10. SELECTED HYDROGRAPHS Northern Cities Management Area San Luis Obispo County, California



19 Well 36L01 Oceano Dunes Deep Well Well Depth: 237 feet (Paso Robles Formation) 13 Water Elevation, feet NAVD88 9 8 7 Ž -1 -2 -3 -4 -5 2,000 Specific Conductivity uS/cm mmmm 1,600 1,200 Temperature °F FIGURE 16. WATER ELEVATION, CONDUCTIVITY, AND TEMPERATURE, WELL 36L01 Northern Cities Management Area Notes:

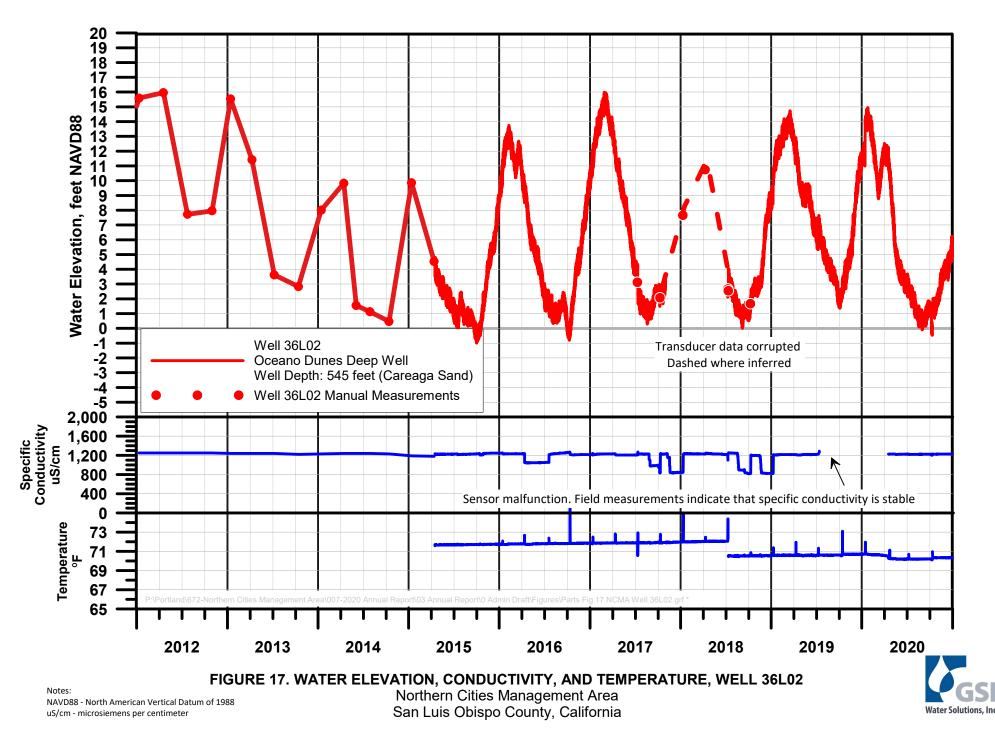
San Luis Obispo County, California

NAVD88 - North American Vertical Datum of 1988

uS/cm - microsiemens per centimeter

Hydrograph Excerpts from the NCMA 2020 Annual Report - Section 3

Water Solutions, Inc



Hydrograph Excerpts from the NCMA 2020 Annual Report - Section 3

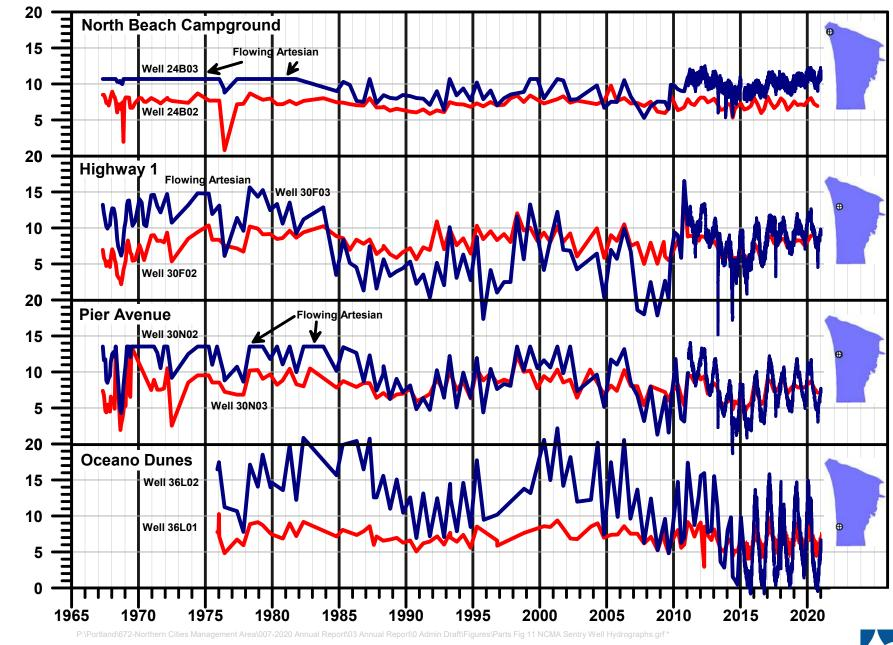


FIGURE 11. SENTRY WELL HYDROGRAPHS Northern Cities Management Area San Luis Obispo County, California



Notes: NAVD88 - North American Vertical Datum of 1988