**APPENDIX B - AERIAL PHOTOS** 

## EDR Aerial Photo Decade Package

### Site Name:

### Client Name:

Meadow Creek Restoration 1860 Laguna Dr Oceano, CA 93445 EDR Inquiry # 6721888.1 Yeh and Associates 391 Front Street,Suite D Grover Beach, CA 93433 Contact: Colter Stopka



Environmental Data Resources, Inc. (EDR) Aerial Photo Decade Package is a screening tool designed to assist environmental professionals in evaluating potential liability on a target property resulting from past activities. EDR's professional researchers provide digitally reproduced historical aerial photographs, and when available, provide one photo per decade.

Search Results:				
Year	Scale	Details	Source	
2016	1"=625'	Flight Year: 2016	USDA/NAIP	
2012	1"=625'	Flight Year: 2012	USDA/NAIP	
2009	1"=625'	Flight Year: 2009	USDA/NAIP	
2005	1"=625'	Flight Year: 2005	USDA/NAIP	
1994	1"=625'	Acquisition Date: January 01, 1994	USGS/DOQQ	
1981	1"=625'	Flight Date: August 01, 1981	USDA	
1978	1"=625'	Flight Date: September 22, 1978	USGS	
1976	1"=625'	Flight Date: June 28, 1976	USGS	
1963	1"=625'	Flight Date: July 02, 1963	USGS	
1960	1"=625'	Flight Date: April 02, 1960	USGS	
1956	1"=625'	Flight Date: September 10, 1956	USDA	
1949	1"=625'	Flight Date: March 31, 1949	USDA	
1939	1"=625'	Flight Date: January 01, 1939	USDA	


When delivered electronically by EDR, the aerial photo images included with this report are for ONE TIME USE ONLY. Further reproduction of these aerial photo images is prohibited without permission from EDR. For more information contact your EDR Account Executive.

#### **Disclaimer - Copyright and Trademark Notice**

This Report contains certain information obtained from a variety of public and other sources reasonably available to Environmental Data Resources, Inc. It cannot be concluded from this Report that coverage information for the target and surrounding properties does not exist from other sources. NO WARRANTY EXPRESSED OR IMPLIED, IS MADE WHATSOEVER IN CONNECTION WITH THIS REPORT. ENVIRONMENTAL DATA RESOURCES, INC. SPECIFICALLY DISCLAIMS THE MAKING OF ANY SUCH WARRANTIES, INCLUDING WITHOUT LIMITATION, MERCHANTABILITY OR FITNESS FOR A PARTICULAR USE OR PURPOSE. ALL RISK IS ASSUMED BY THE USER. IN NO EVENT SHALL ENVIRONMENTAL DATA RESOURCES, INC. BE LIABLE TO ANYONE, WHETHER ARISING OUT OF ERRORS OR OMISSIONS, NEGLIGENCE, ACCIDENT OR ANY OTHER CAUSE, FOR ANY LOSS OF DAMAGE, INCLUDING, WITHOUT LIMITATION, SPECIAL, INCIDENTAL, CONSEQUENTIAL, OR EXEMPLARY DAMAGES. ANY LIABILITY ON THE PART OF ENVIRONMENTAL DATA RESOURCES, INC. IS STRICTLY LIMITED TO A REFUND OF THE AMOUNT PAID FOR THIS REPORT. Purchaser accepts this Report "AS IS". Any analyses, estimates, ratings, environmental risk levels or risk codes provided in this Report are provided for illustrative purposes only, and are not intended to provide, nor should they be interpreted as providing any facts regarding, or prediction or forecast of, any environmental risk for any property. Only a Phase I Environmental Site Assessment performed by an environmental professional can provide information regarding the environmental risk for any property. Additionally, the information provided in this Report is not to be construed as legal advice.


Copyright 2021 by Environmental Data Resources, Inc. All rights reserved. Reproduction in any media or format, in whole or in part, of any report or map of Environmental Data Resources, Inc., or its affiliates, is prohibited without prior written permission.

EDR and its logos (including Sanborn and Sanborn Map) are trademarks of Environmental Data Resources, Inc. or its affiliates. All other trademarks used herein are the property of their respective owners.








# Source: UCSB. Flight Date: May 04, 1940




Page B-4 of 19














Source: UCSB. Flight Date: July 12, 1960













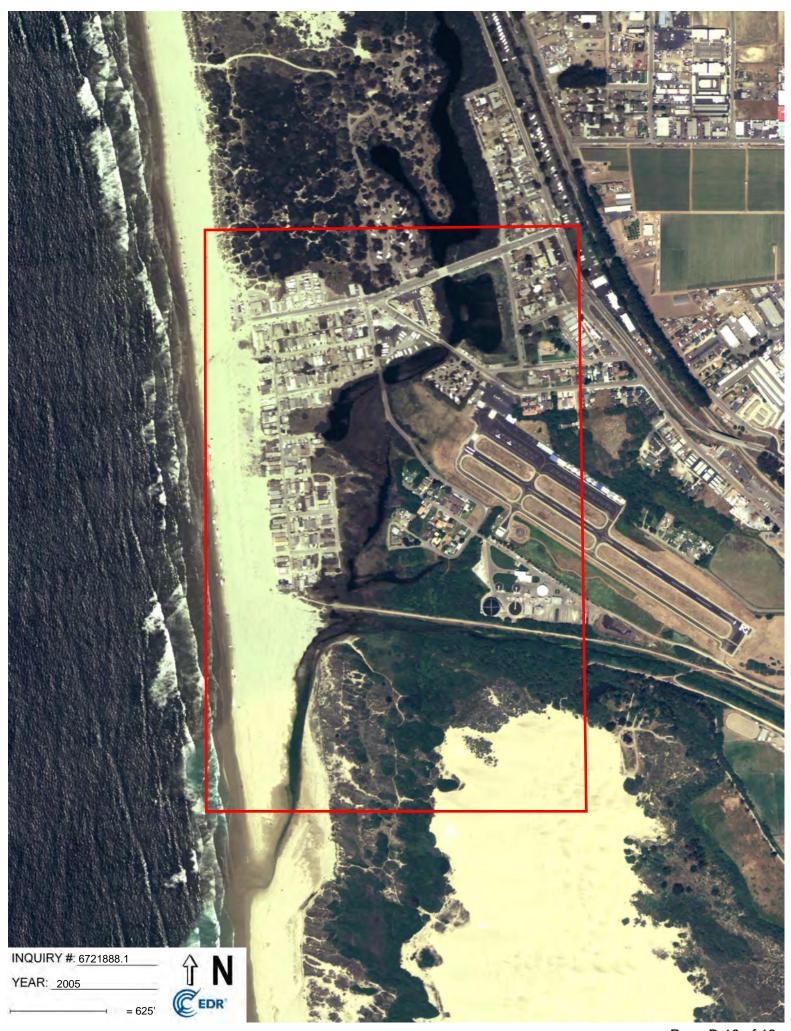




Page B-14 of 19



# Source: UCSB. Flight Date: October 13, 2001



Page B-16 of 19



Page B-17 of 19



Page B-18 of 19



Page B-19 of 19